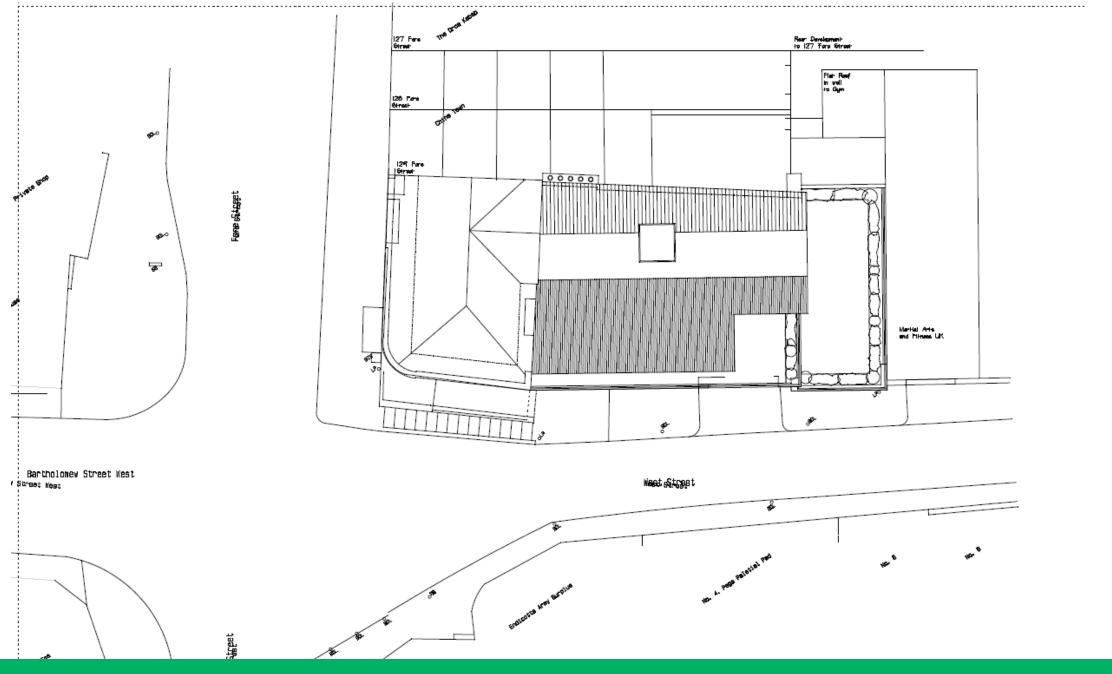


**SITE LOCATION PLAN** 



**AERIAL VIEW** 



**EXISTING SITE PLAN** 



**PHOTO OF EXISTING SITE** 



As Existing Approved 2012

#### **EXISTING AND APROVED ELEVATIONS**



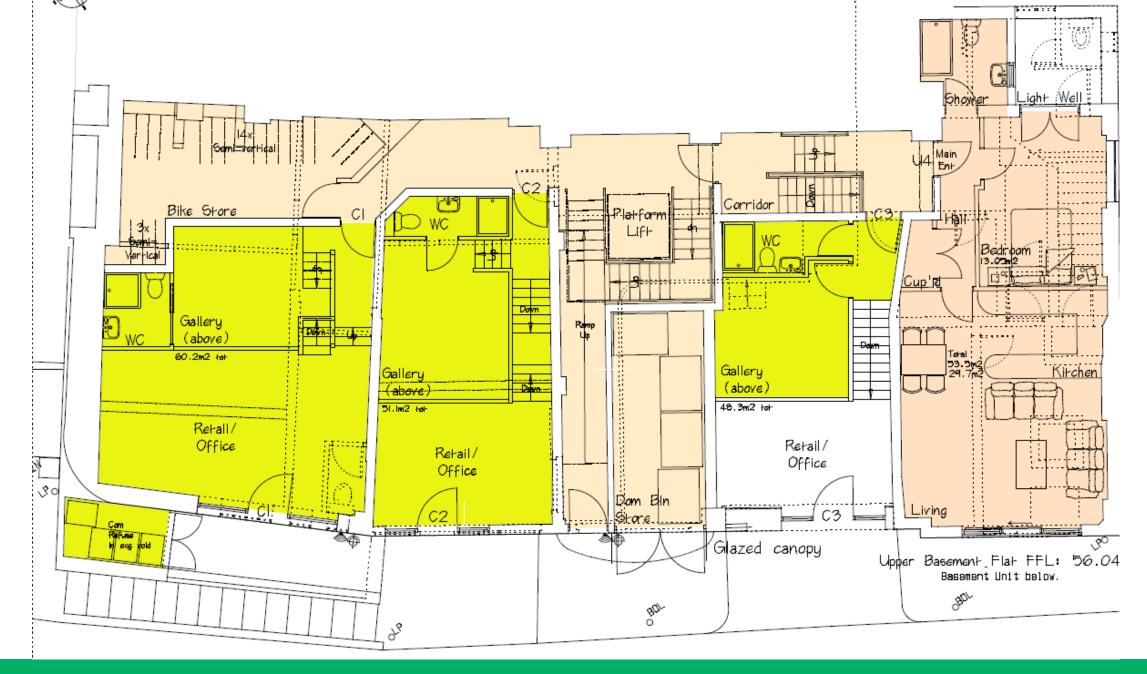
Approved 2012

Proposed

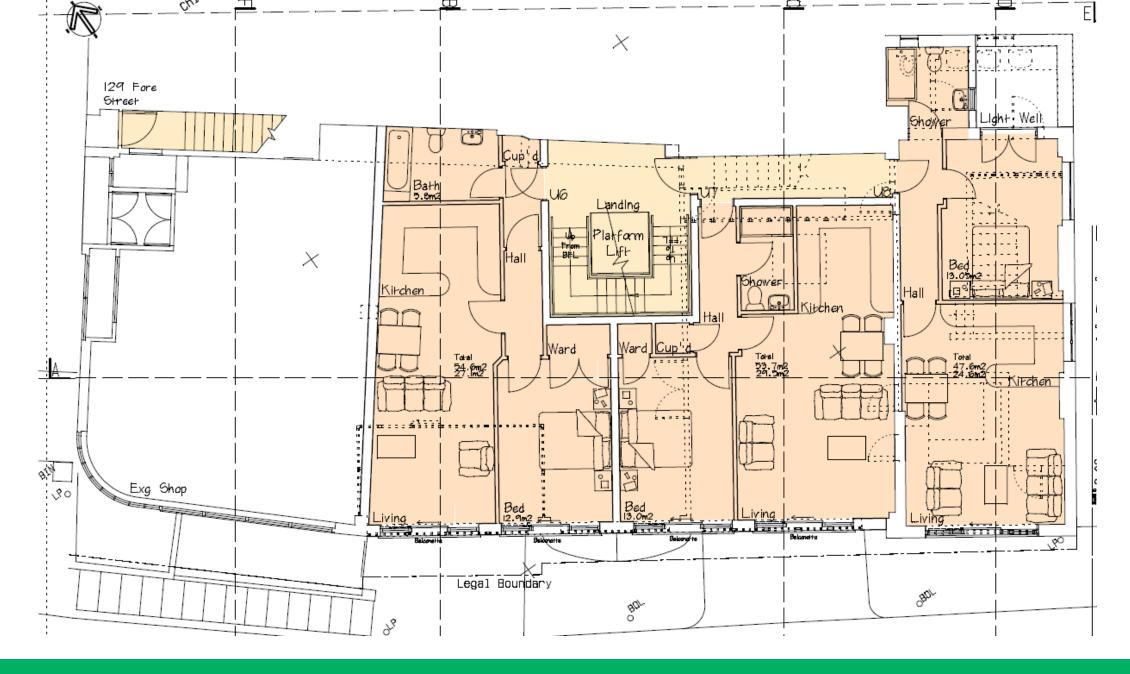
# **APPROVED ELEVATION AND PROPOSED ELEVATION**



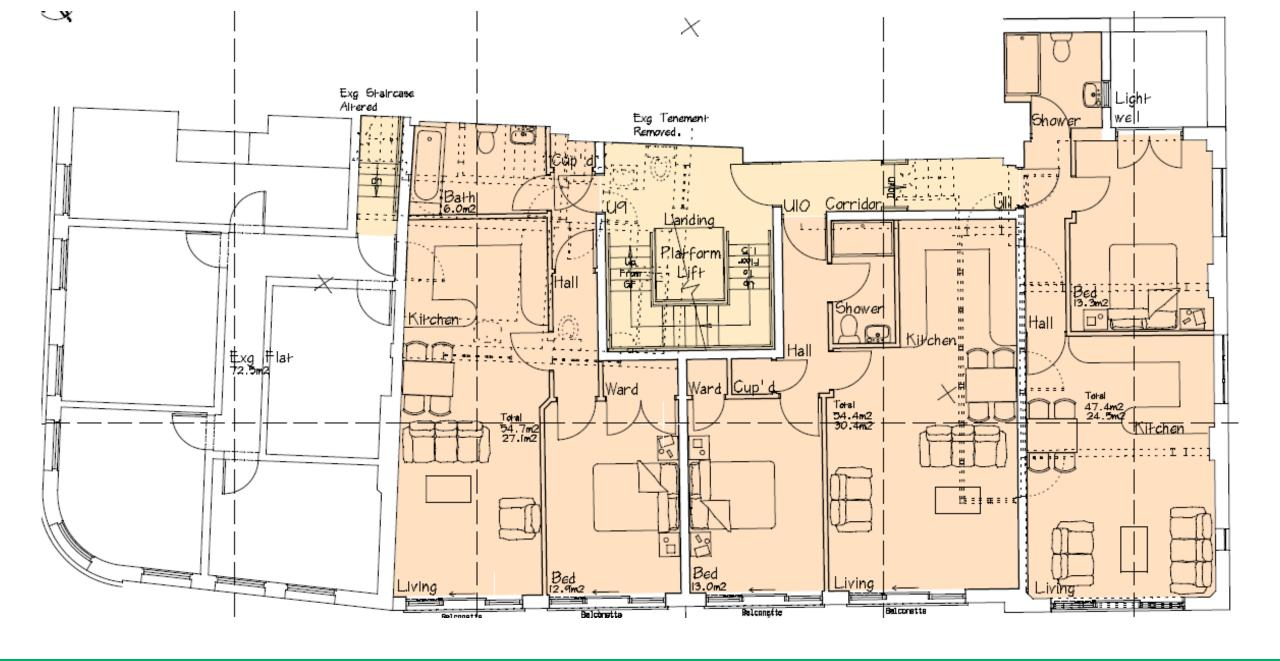
#### PROPOSED LOWER-LOWER GROUND FLOOR PLAN



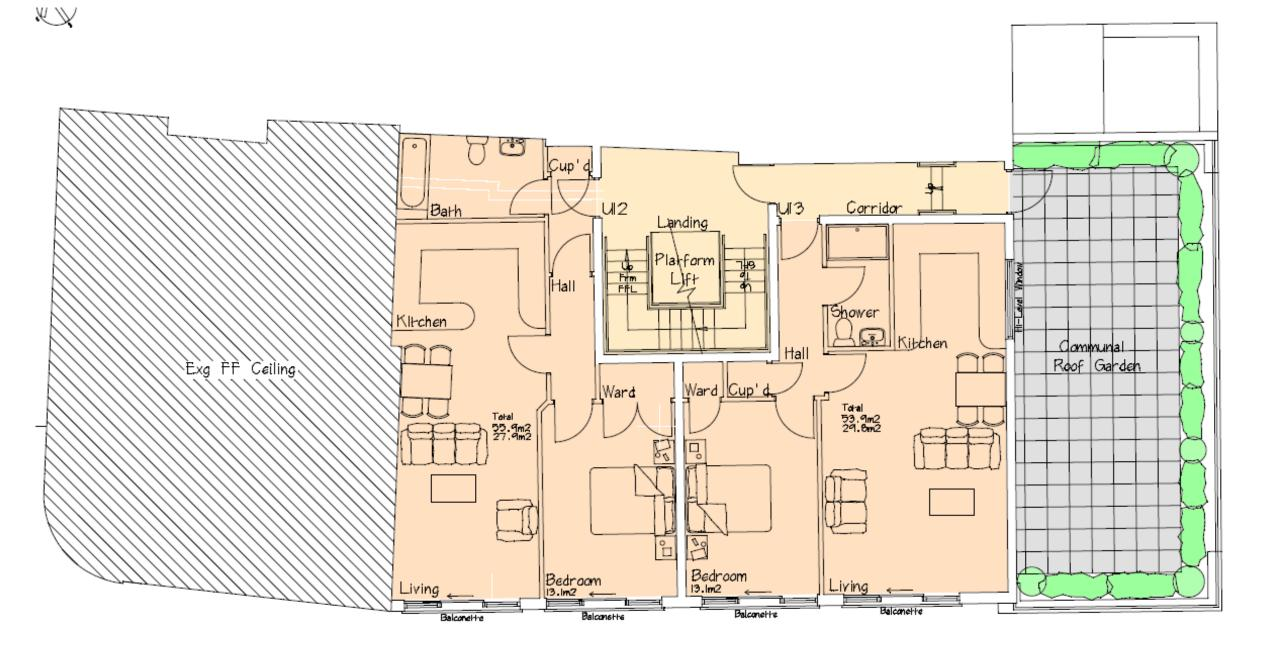
# PROPOSED UPPER-LOWER GROUND FLOOR PLAN



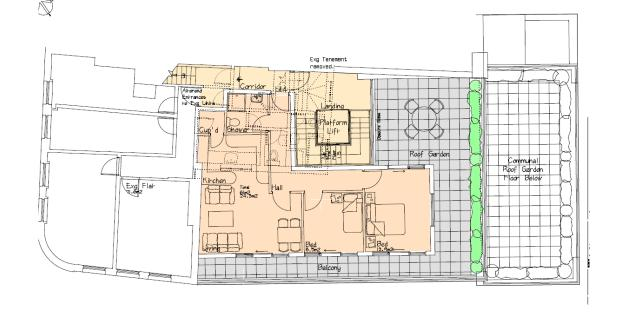
GROUND FLOOR PLAN (NO CHANGE TO APPROVED)



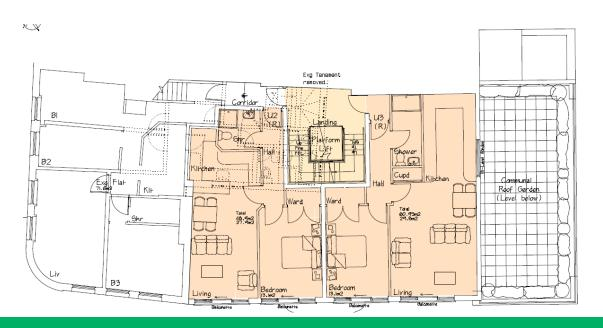
# LOWER-FIRST FLOOR PLAN (NO CHANGE TO APPROVED)



# **UPPER-FIRST FLOOR PLAN (NO CHANGE TO APPROVED)**

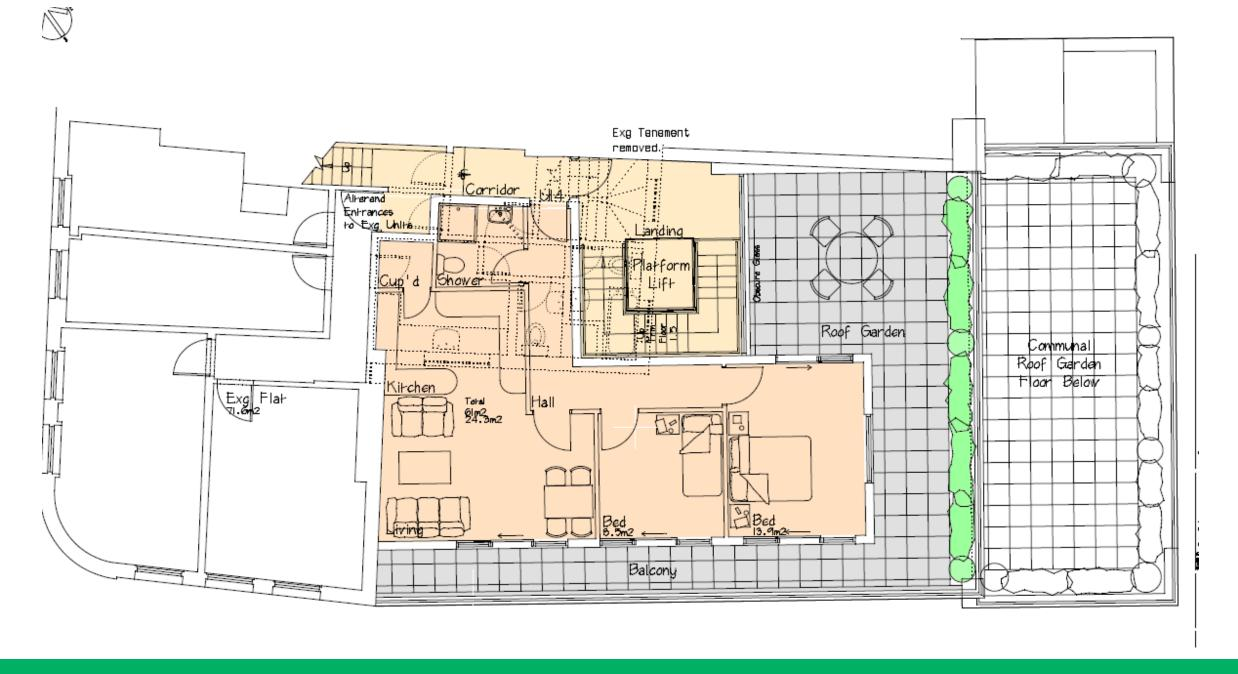


Second Floor Plan as approved 2012

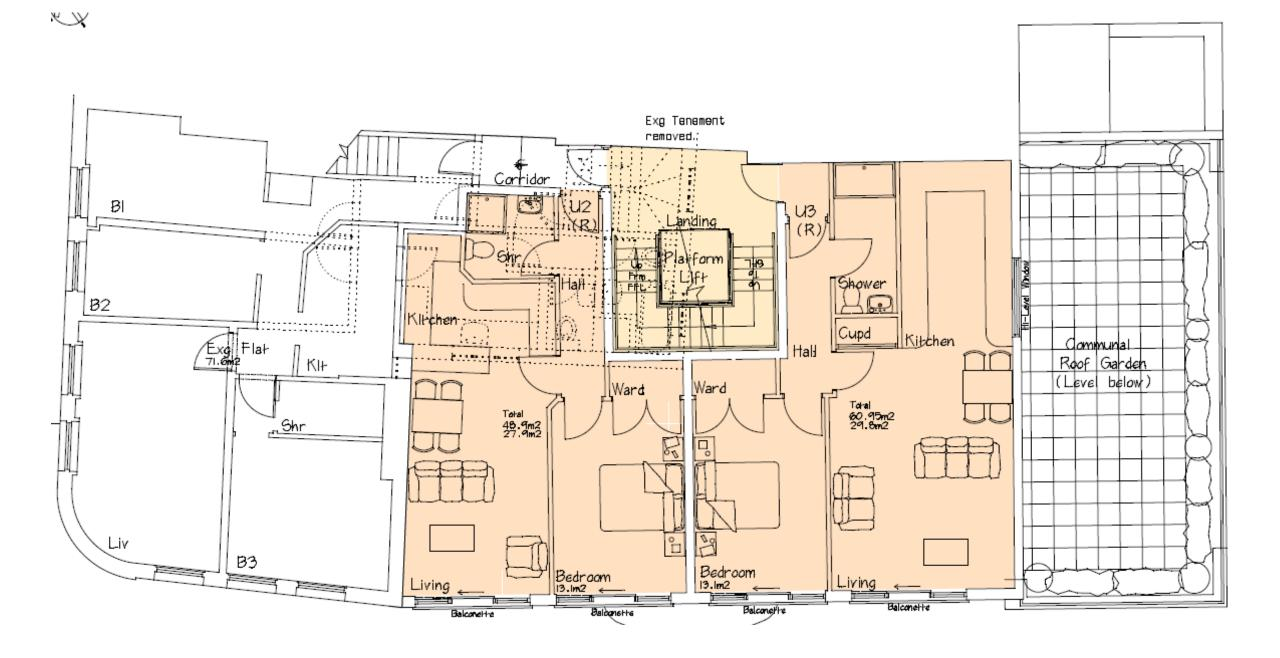


Second Floor Plan as Proposed

# SECOND FLOOR PLAN AS APPROVED AND PROPOSED



# **SECOND FLOOR PLAN AS APPROVED**



# **SECOND FLOOR PLAN AS PROPOSED**



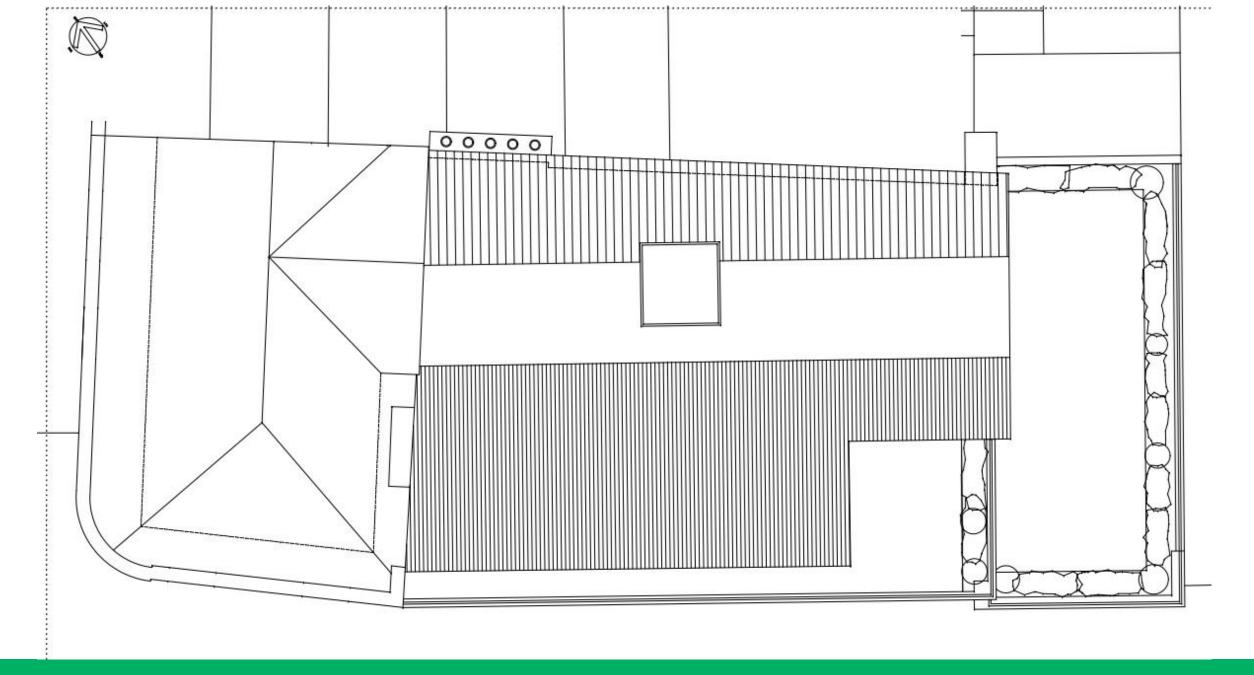
#### **APPROVED ELEVATION AND PROPOSED ELEVATION**



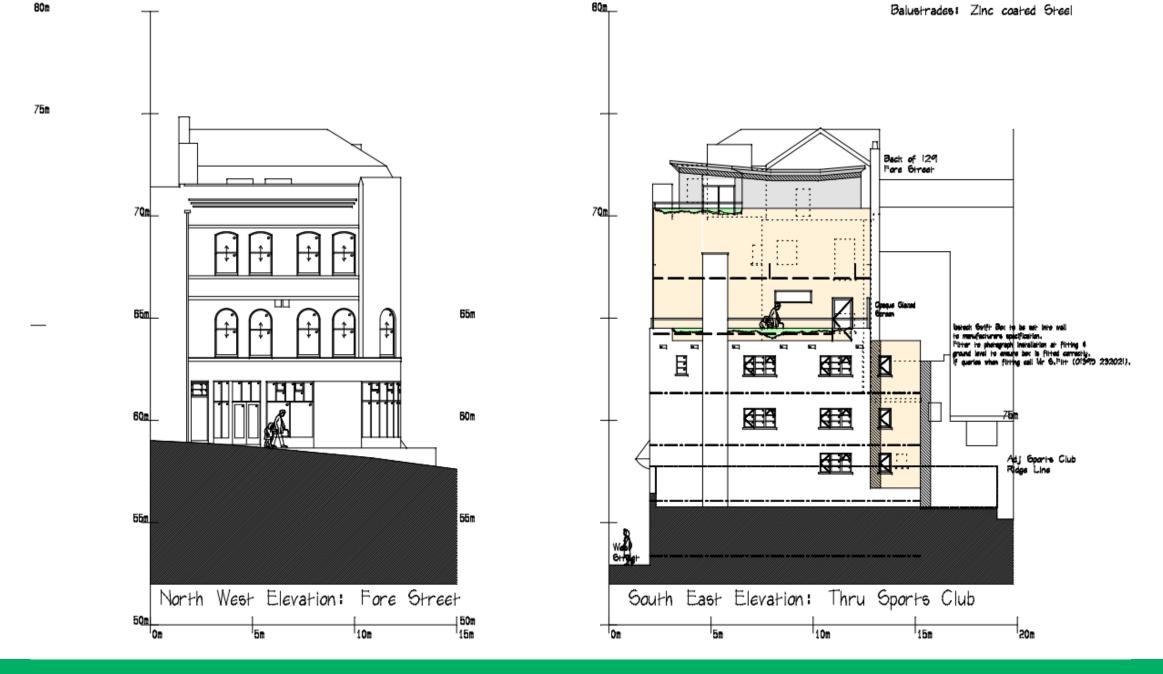
# PROPOSED THIRD FLOOR PLAN



#### **APPROVED ELEVATION AND PROPOSED ELEVATION**



# **PROPOSED ROOF PLAN**



#### PROPOSED NW AND SE ELEVATIONS



PROPOSED WEST STREET ELEVATION



PHOTO OF EXISTING SITE FROM EAST



PHOTO OF EXISTING SITE FROM WEST 1


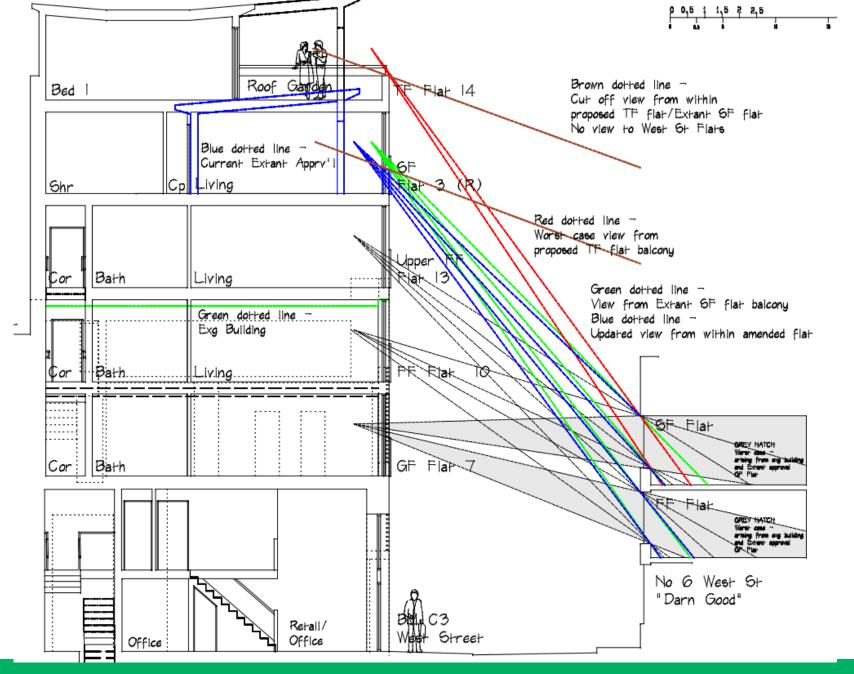


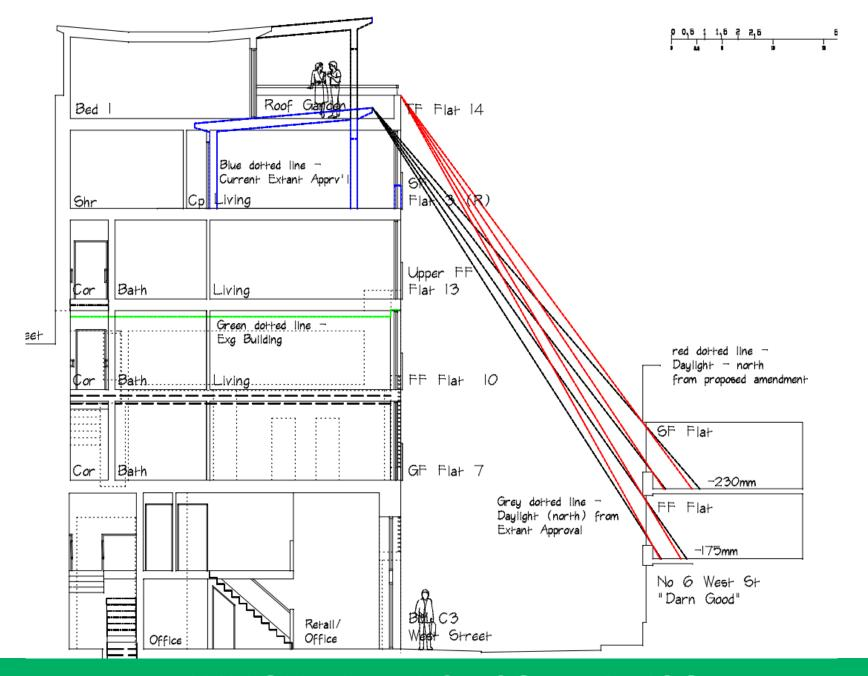
PHOTO OF EXISTING SITE FROM WEST 2



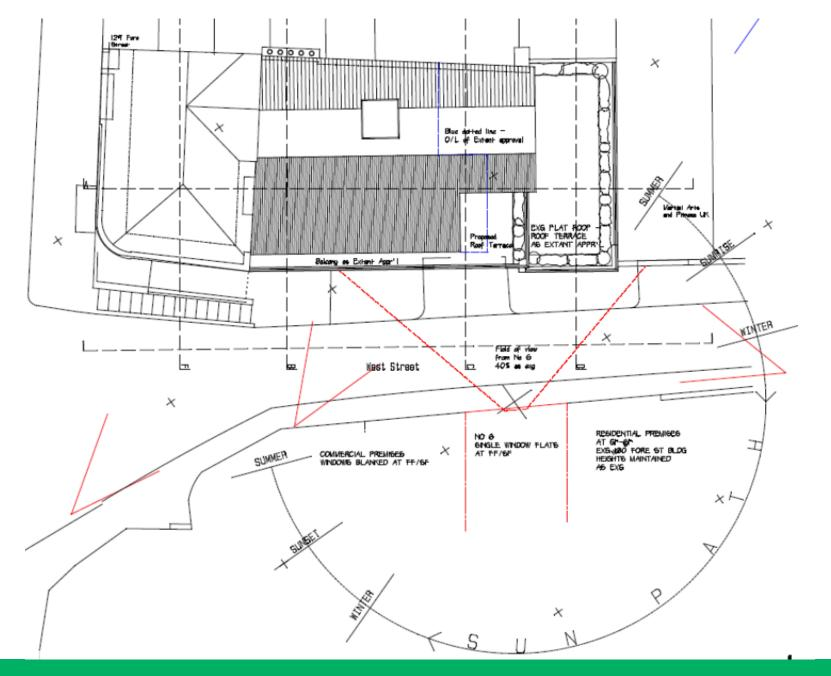
PHOTO OF EXISTING SITE FROM WEST 3



#### **OVERLOOKING FROM PROPOSAL**



#### DAYLIGHT IMPACT COMPARISON



**SUNLIGHT PATH PLAN** 




**EXISTING VIEW FROM OPPOSITE WINDOW** 




VIEW FROM OPPOSITE WINDOW WITH ROUGH MASSING SHOWN



**3D Visuals** 



**3D Visuals** 



**3D Visuals** 



**3D Visuals** 



**3D Visuals** 



**3D Visuals**